
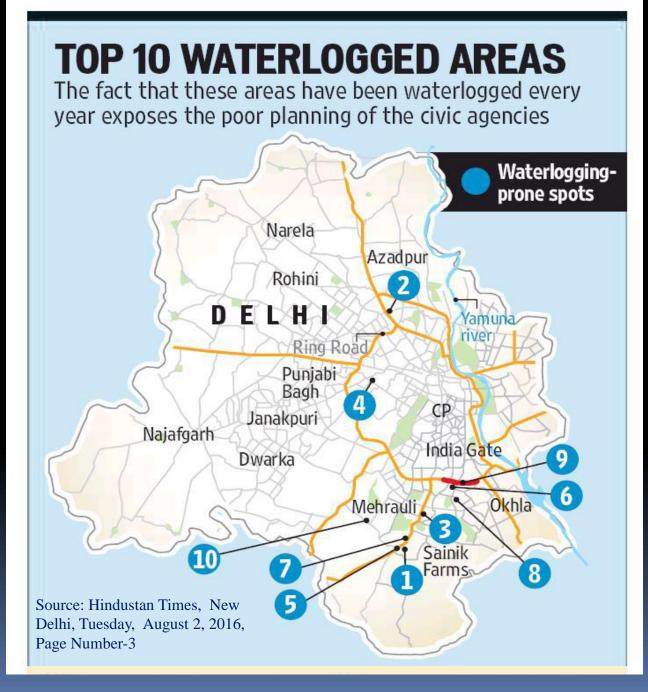
## Waterlogged Areas in Delhi during Monsoon-2016 on School Bhuvan-NCERT Portal



Dr. Aparna Pandey Professor of Geography NCERT

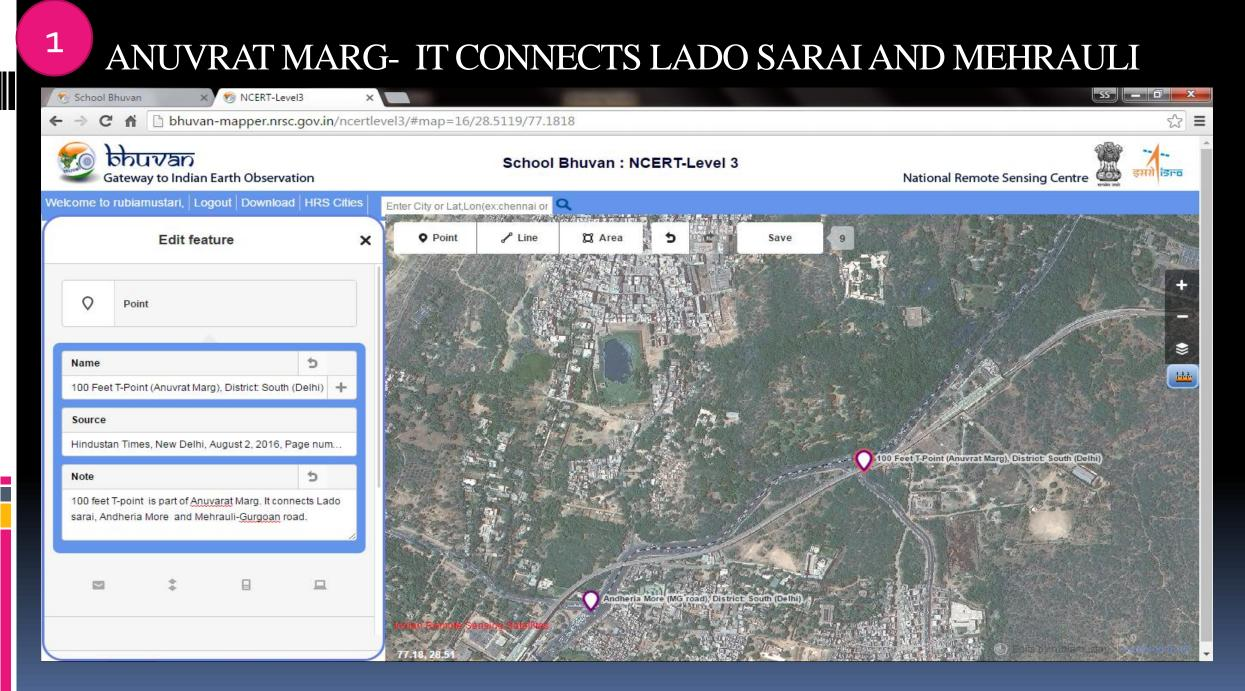
Sunil Sisodia Junior Project Fellow NCERT



Every year Delhi experiences problem of waterlogging during monsoon.

Waterlogging on roads creates traffic jams across the city. Several low lying areas, arterial roads and underpass get waterlogged during heavy rains.



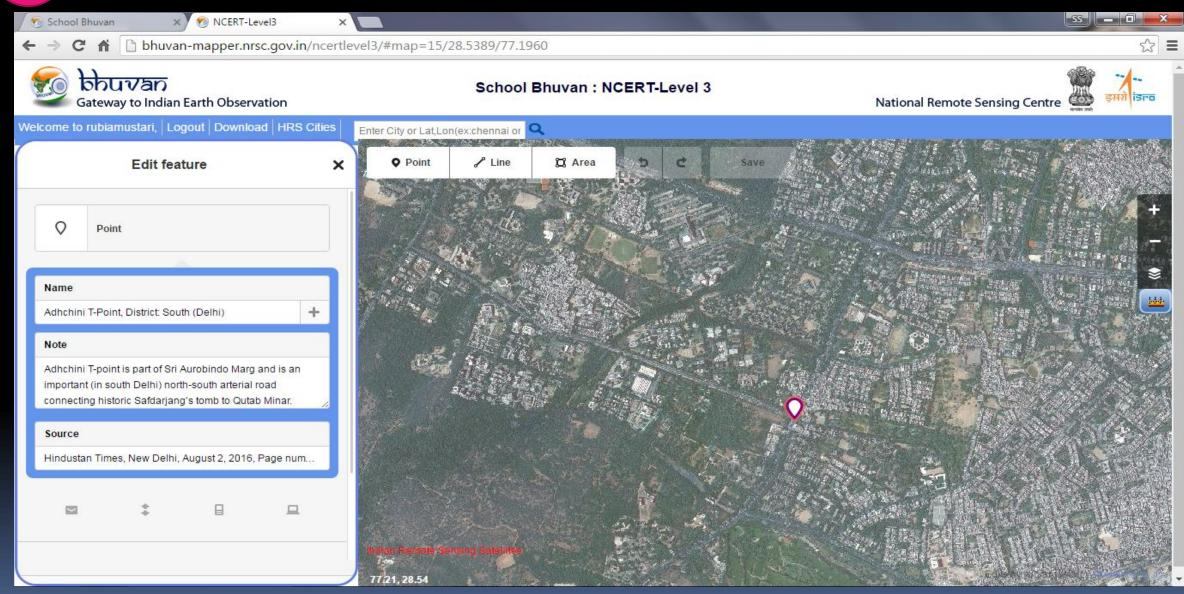


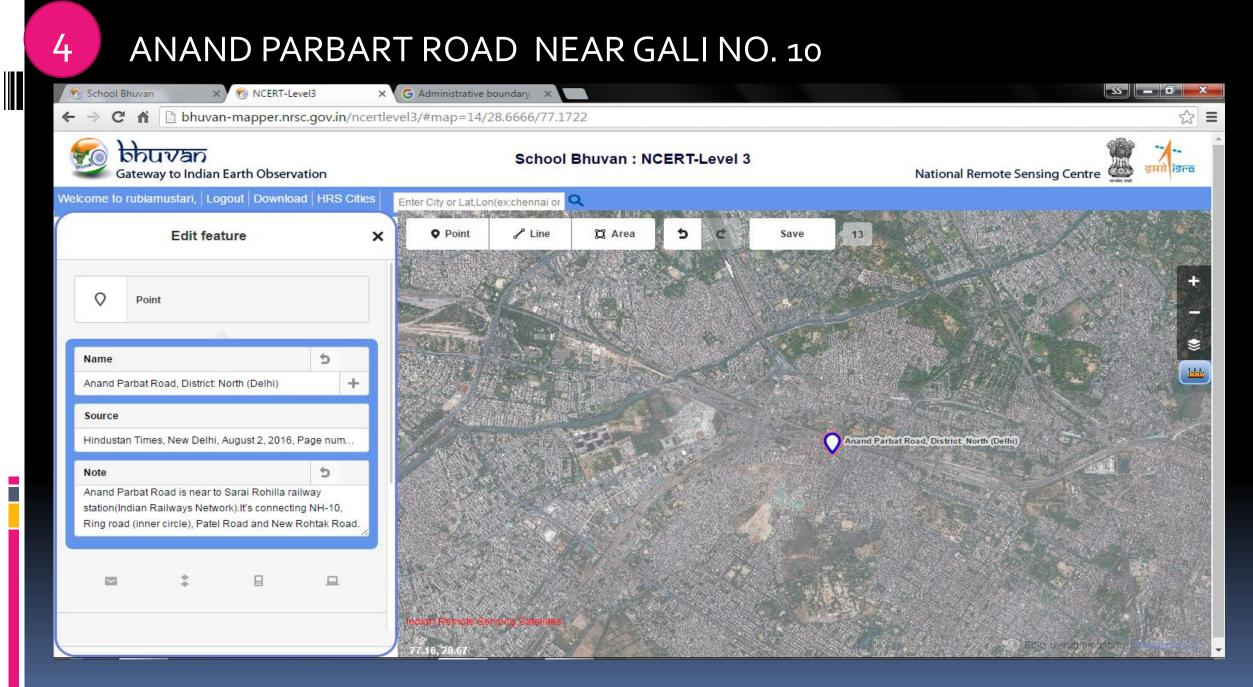
#### ADARSH NAGAR – IT IS LINKED WITH AZADPUR FRUIT & VEGETABLE MARKET ALONG WITH SANJAY GANDHI INDUSTRIAL AREA. IT ALSO CONNECTS OUTER RING ROAD TO INNER PARTS OF NORTH-WEST DELHI.

2

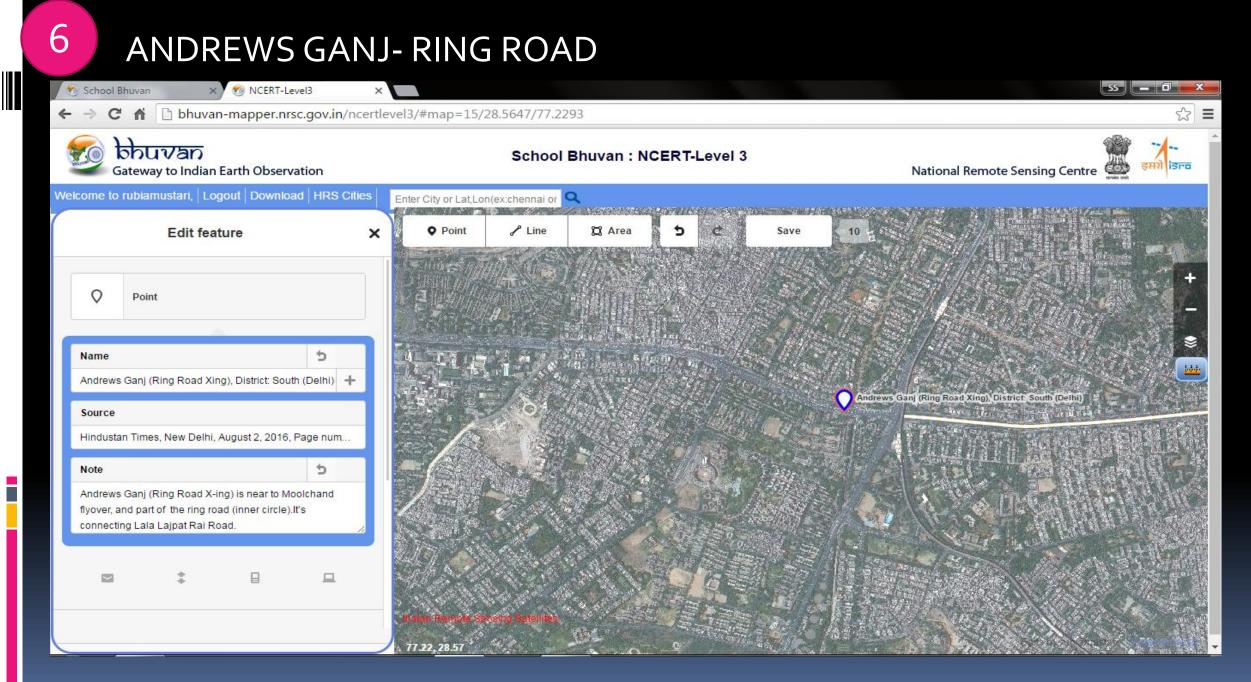
100	School Bhi	uvan	NCERT-I	Levels	X G Administrativ	e boundary, X										
4	⇒ C	n 🗅 bhuva	an-mapper.n	rsc.gov.in/nce	rtlevel3/#map=1	5/28.7159/77. <mark>1</mark>	728								\$	≡
1990		huvan teway to India	n Earth Obser	vation		School	l Bhuvan : N	ICERT-L	evel 3			National Remo	te Sensing Centre		इसरो ंडल्व	1
Wel	come to ru	ubiamustari,   L	ogout   Downle	oad HRS Cities	Enter City or Lat,	Lon(ex:chennai or	٩									
		Edit fe	ature	3	× • Point	🖍 Line	🛱 Area	5	c	Save	13		1997			
	<b>\</b>	Point	A.											-Pa	-	
	Name Adarsh Na	gar (Metro Statior	n), District: North	5 West (D +												> 
	Source Hindustan	Times, New Delh	i, August 2, 2016	6, Page num					Adar	sh Nagar (Metro S	tation), District: No	orth West (Delhi)				
	railway sta	gar (Metro Statior tion of the Indian with National Hig	railways network	. It's also												
	Ø	*	Ð	<u>_</u>	Inter Periote	Sensing Batelikes									X	
					77.17,28.72	1 Parts		A.	A CA	and a		1 Alexand	C Ecle Consiam	add -		<b>.</b>

### ADHCHINI T- POINT, AUROBINDO MARG

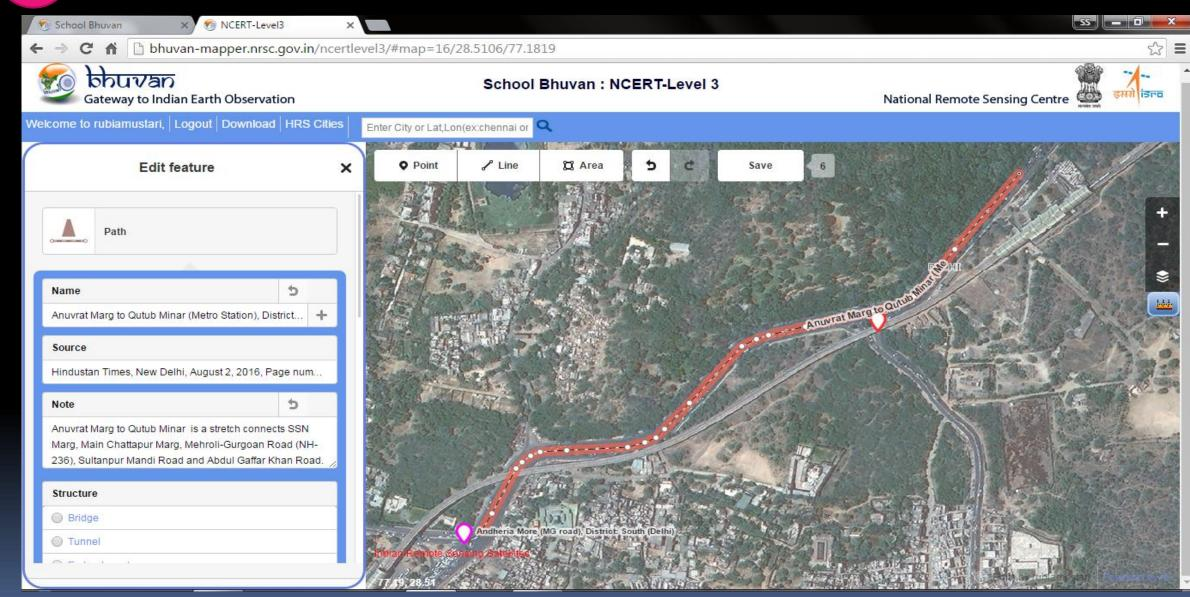




5 ANDHERIA MOR	E ON MG ROAD	
School Bhuvan 🗙 🧐 NCERT-Level3 🗙		
← → C f bhuvan-mapper.nrsc.gov.in/ncertlev	el3/#map=16/28.5084/77.1751	☆ ≡
Gateway to Indian Earth Observation	School Bhuvan : NCERT-Level 3	National Remote Sensing Centre
Welcome to rubiamustari, Logout Download HRS Cities	Enter City or Lat,Lon(ex:chennai or	
Edit feature X	♥ Point 🖌 Line ஜ Area 5 C Save 3	
Point     ■		Anuvar Margio Cr. +
Name     5       Andheria More (MG road), District: South (Delhi)     +		
Source Hindustan Times, New Delhi, August 2, 2016, Page num	A PAR A	Andheria More (MG road); District: South (Delhi)
Note 5 Andheria More (MG) road is near to Chattarpur Metro Station.It's connected with NH-236 (Mehrauli-Gurgoan Road), Anuvrat Marg and Abdul Gaffar Khan Marg.		
	Incher Remote Selensing Salesings	



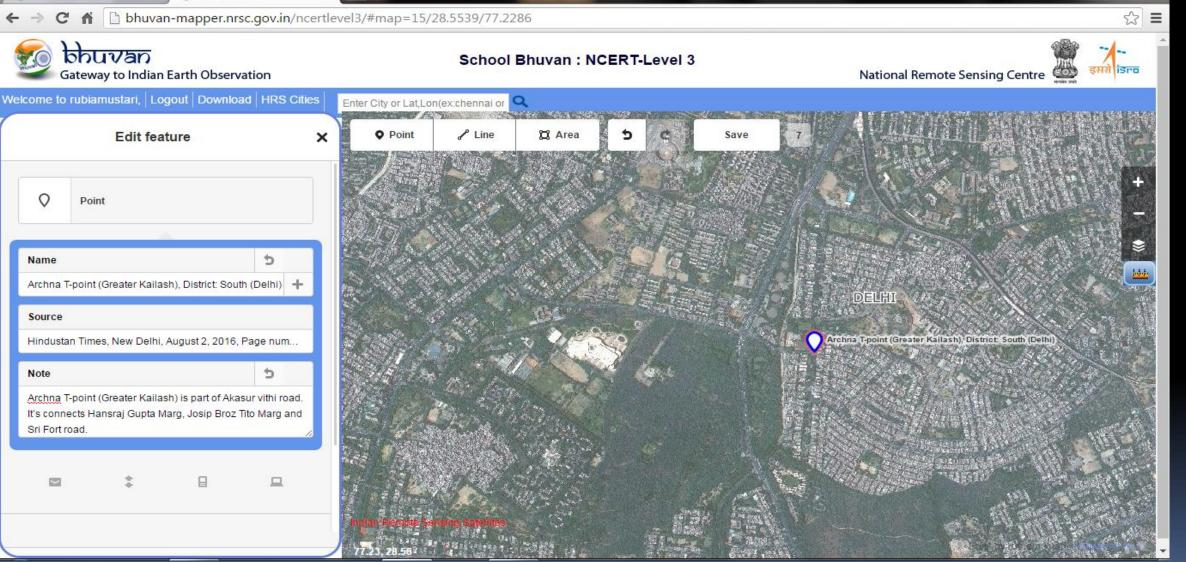
#### ANUVRAT MARG TO QUTUB MINAR



O

Name

Note



SS - 🗊

#### ASHRAM CHAOWK TO MOOL CHAND FLYOVER

School Bhuvan X 🗞 NCERT-Level3	× G Administrative boundary, ×	
← → C 🖌 🗋 bhuvan-mapper.nrsc.gov.in/nce	tlevel3/#map=15/28.5675/77.2470	£2 ■
Gateway to Indian Earth Observation	School Bhuvan : NCERT-Level 3	National Remote Sensing Centre
Welcome to rubiamustari,   Logout   Download   HRS Citie	Enter City or Lat,Lon(ex:chennai or	
Edit feature	C Point & Line & Area 5 C Save 13	
Тгаск	A DESCRIPTION OF THE ADDRESS OF THE	+
Name     S       Ashram Chowk to Moolchand Flyover (ring road), Di     +		
Source Hindustan Times, New Delhi, August 2, 2016, Page num		
Note 5 Ashram Chowk to Moolchand Flyover is a crossways located on the southeastern corner of the Delhi ring road (inner circle). It's at the intersection of the ring road and		Astranctost
Type grade3, grade2, grade4 👻		Contraction of the second
One Way	Tustan Remote Sensing Solisities	The second

10 C-9 BLOCK INT	ERSECTION IN VASANT KUNJ	
School Bhuvan × 🗞 NCERT-Level3 ×		
← → C A D bhuvan-mapper.nrsc.gov.in/ncertle	evel3/#map=15/28.5374/77.1451	
Gateway to Indian Earth Observation	School Bhuvan : NCERT-Level 3	National Remote Sensing Centre
Welcome to rubiamustari, Logout Download HRS Cities	Enter City or Lat,Lon(ex:chennai or	
Edit feature X	♥ Point 🖌 Line 🕅 Area 🧿 🖒 Save 9	Mar and the second
Name   C-9 block intersection (Vasant Kunj), District South   C-9 block intersection (Vasant Kunj), District South   Materia   Materia   Source   Hindustan Times, New Delhi, August 2, 2016, Page num.   Note   C-9 block intersection (Vasant Kunj) is part of the Mehrali and Mahipalpur Road. It's connected with Abdul Gaffar Kan Marg, Nangal Dewat Road, Nelson Mandela Marg, to recent the section of the Mehrali and Mahipalpur Road. It's connected with Abdul Gaffar Kan Marg, Nangal Dewat Road, Nelson Mandela Marg, to recent the section of the Mehrali and Mahipalpur Road. It's connected with Abdul Gaffar Kan Marg, Nangal Dewat Road, Nelson Mandela Marg, to recent the section of the Mehrali and Mahipalpur Road. It's connected with Abdul Gaffar Kan Marg, Nangal Dewat Road, Nelson Mandela Marg, to recent the section of the mehrali and Mahipalpur Road. It's connected with Abdul Gaffar Kan Marg, Nangal Dewat Road, Nelson Mandela Marg, to recent the section of the mehrali and Mahipalpur Road. It's connected with Abdul Gaffar Kan Marg, Nangal Dewat Road, Nelson Mandela Marg, to recent the section of the mehrali and Mahipalpur Road. It's connected with Abdul Gaffar Kan Marg, Nangal Dewat Road, Nelson Mandela Marg, to recent the section of the mehrali and Mahipalpur Road. It's connected with Abdul Gaffar Kan Marg, Nangal Dewat Road, Nelson Mandela Marg, to recent the section of the mehrali and Mahipalpur Road. It's connected with Abdul Gaffar Kan Marg, Nangal Dewat Road, Nelson Mandela Marg, Nangal Marg, Nangal Marg, Nangal Marg, Nangal	C the interest C the set C the	Transford and a state of the st

# WATER LOGGED AREAS IN DELHI DURING MONSOON ON SCHOOL BHUVAN-NCERT.

School Bhuvan X 🧐 NCERT-Level3	× G A	dministrative bo	undary, ×						
← → C ⋒ 🗋 bhuvan-mapper.nrsc.gov.in/n	certlevel3/#	#map=10/28	3.670 <mark>4</mark> /77.161	13					\$
Sateway to Indian Earth Observation		School Bhuvan : NCERT-Level 3						National Remote Sensing Centre	
Welcome to rubiamustari, Logout Download HRS Cit	ies Enter	City or Lat,Lon(	ex:chennai or						
Edit feature	×	• Point	🖌 Line	🕱 Area	¢	e l	Save	13	
Area						JA.			+
Name 5				A					
Administrative boundary, Delhi +						a the set	0		
Source				F. W. A. I			Anan	nd Parbat Road, District: North (Delhi)	
Economic Survey of Delhi, 2014-15		Star -	1 10-10	ma and the		dministrativ	re boundary, Delhi		
Note Delhi is located at 28.61°N 77.23°E, and lies in North- Central part of India. It borders the Indian states of Haryana on the north, west and south and Uttar Pradesh (UP) to the	100 million (100 m						0 0	Archna T-point (Greater Kailash), District: South (Delhi) Feet T-Point (Anuvrat Marg), District: South (Delhi)	
	inda	an Pomote Sen 50, 28.75	ang Satelline			X			

## Activity:

Collect information from different sources about waterlogged areas during Monsoon in your city.

Develop a map of your own district on School Bhuvan-NCERT portal and show waterlogged areas during heavy rainfall.